
OREGON INVENTORY OF HISTORIC PROPERTIES HISTORIC RESOURCE INVENTORY FORM

HISTORIC NAME: A.E. Davis Residence	DATE OF CONSTRUCTION: c. 1885
COMMON NAME:	ORIGINAL USE: Residence
ADDRESS: 702 Fourth Avenue	PRESENT USE: Residence
OWNER: John & Emma Renner, 702 Fourth Avenue	ARCH./BLDR.: Unknown
	STYLE: Vernacular
T/R/S: 3-1E-1AA TAX LOT: 2600	BLDG. STRUC. DIST. SITE OBJ. (CIRCLE)
ADDITION: Plat of Canemah	THEME: Architecture, 19th Century
LOT: 1 BLOCK: 13 QUAD: Oregon City	
PLAN TYPE/SHAPE: Rectangular with rear extension	NO. OF STORIES: 2
FOUNDATION MATERIAL: Wood	BASEMENT (Y/N): No
ROOF FORM & MATERIALS: Gable roof. Composition.	
WALL CONSTRUCTION: Wood	STRUCTURAL FRAME: Stud
PRIMARY WINDOW TYPE: Some four-over-four windows. S	
SURFACING MATERIALS: Asbestos shingles.	
DECORATIVE FEATURES: Pent-roof has square posts with	decorative capitals and engaged
OTHER: pilasters at the house. One-story extension	at rear.
CONDITION: EXCELLENT GOOD FAIR X	DETERIORATED MOVED (date)
EXTERIOR ALTERATIONS/ADDITIONS (dated): Many four-opanes, n.d. Asbestos shingles cover original siding	ver-four windows replaced with 1/1 , n.a. One-story extension at rear.
NOTEWORTHY LANDSCAPE FEATURES: None.	
ASSOCIATED STRUCTURES: Shed.	
KNOWN ARCHAEOLOGICAL FEATURES: None.	
GEOGRAPHIC SETTING: Occupies a corner lot, which is Fourth Avenue and unbuilt Fifth Avenue, unbuilt Appe Also on this block is a vacant-quarter-block lot, an	erson Street, and an unniproved affey.
STATEMENT OF SIGNIFICANCE: (Historical and/or archipersons, contexts): A.E. Davis was an agent for the Despite alterations, this house retains its basic 18 porch and porch posts. It is significant for its agwho, because of his position in the Mills, was an im NR District, it is classified as a Primary structure	e Oregon City Mills in the late 1880's. 880's appearance, including the original ge and its association with A.E. Davis, apportant person in Canemah. In the
SOURCES: Oregon Gazetteer, 1888. Sanborn Insurance County Tax Rolls, 1901. Pioneer National Title Comp	Map, 1900, 1911, 1925. Clackamas Dany Records, Oregon City.
NEGATIVE NO: IV-A-15, 16 SLIDE NO:	RECORDED BY: Patricia Erigero DATE: 1983
And the state of t	SHPO INVENTORY NO.:

OREGON INVENTORY OF HISTORIC PROPERTIES HISTORIC RESOURCE INVENTORY FORM - TWO

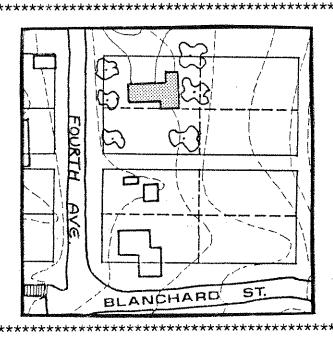
012 A 45"	0 5-	n •	to the	T/R/S: 3-1E-1AA TA	. V	LOT	2600
NAME	A . t	HAVIC	Residence	1/K/3: 3=1E=1MM	i۸	LVI	7.000

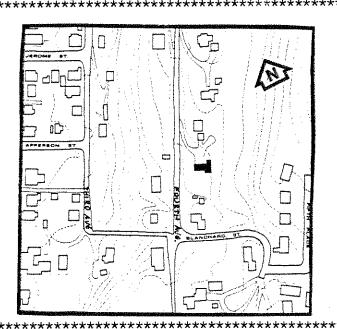
ADDRESS: 702 Fourth Avenue QUADRANGLE: Oregon City



NEGATIVE NO. IV-A-15, 16

SLIDE NO.





GRAPHIC AND PHOTO SOURCES:	Base Map of Canemah.	Oregon City Planning Department
Photograph, 1988.		

SHPO INVENTORY NO.:

Oregon Historic Site Form

Davis, A E, House 702 4th Ave Oregon City, Clackamas County

LOCATION AND PROPERTY NAME	
address: 702 4th Ave	historic name: Davis, A E, House
addrs	
Oregon City vcnt Clackamas County	current/ other names:
Optional Information	block nbr: lot nbr: tax lot nbr:
assoc addresses: (former addresses, intersections, etc.)	township: 3S range: 1E section: 1 1/4:
location descr:	zip:
(remote sites)	
PROPERTY CHARACTERISTICS	1
resource type: Building height (# stories): 1.5	total # eligible resources: total # ineligible resources:1
elig. evaluation: eligible/contributing	NR status: Listed in Historic District
primary constr date: 1885 (c.) secondary date: (c.) (optionaluse for major addns)	NR date listed: (indiv listed only; see Grouping for hist dist)
primary orig use: Single Dwelling	orig use comments:
secondary orig use:	
primary style: MID-19TH & LATE VIC.: Other	prim style comments:
secondary style:	sec style comments:
primary siding: Horizontal Board	siding comments:
secondary siding:	
plan type: Side Passage/Entry	architect:
	builder:
comments/notes: 1 NC secondary building; Historic addition	
GROUPINGS / ASSOCIATIONS	
survey project name or other	Listed Historic District
grouping name Canemah Historic District RLS Survey Update 2007	Survey & Inventory Project
farmstead/cluster name:	external site #:
<u> </u>	(ID# used in city/agency database)
SHPO INFO FOR THIS PROPERTY	
NR date listed: NHD	
ILS survey date: 3/20/2008	
RLS survey date: 6/1/2007	
Gen File date:	
106 Project(s)	
	Northeast facade, looking northwest

Printed on: 6/18/2009 Page 137 of 240

Oregon Historic Site Form

Davis, A E, House 702 4th Ave Oregon City, Clackamas County

ARCHITECTURAL / PROPERTY DESCRIPTION

(Include expanded description of the building/property, setting, significant landscape features, outbuildings, and alterations)

The house is composed of a 1 1/2 story front gabled rectangular portion facing north to 4th Avenue located at the west side of unimproved Apperson Street on a level bench area of land slightly above the street. There is a one story 'L' shaped service addition at the rear that is indicated on the 1911 Sanborn map. The roof of the addition has been extended down on the west side.

Exterior Finish Materials: Roof: medium sloped roof (approx 8:12) with composition shingles and center brick chimney; channel siding with corner boards and plain trim; wide rake board, water table; vertical T&G skirt boards to grade cover footings (possibly brick or concrete piers) addition similar; Full width front porch with hip supported on four posts (posts are replacements)

Windows: wood double hung; many 4/4, some 1/1; single units; other smaller units and porch infill; Doors: Wood and wood-glass panel stile and rail. All with flat trim.

Alterations: minor alterations including some at windows, front porch posts, steps and railings, rear porch; new decks at rear.

Landscape: Open grass-pasture setting with limited shrubs and trees on this relatively level site; white picket fence at property lines; small fruit trees at rear and native pine at front.

HISTORY

(Chronological, descriptive history of the property from its construction through at least the historic period [preferably to the present])

In 1889 Arthur E. Davis was listed as agent for the Portland Flouring Mills and lived in his home high on the hill in Canemah. While Davis lived in Canemah, he was the mill's agent in Oregon City. By 1899 he was treasurer of the company and lived in Portland on N.E. Ainsworth Street. The Portland Flouring Mills was owned and operated by T.B. Wilcox and Charles E. Ladd and had grown to a position of economic prominence in the Pacific Northwest grain business, shipping a great deal of flour to Asia. Also working for the company was another Canemah resident, Joseph Ganong, who began as a bookeeper and was named President of the company when Wilcox died unexpectedly during WWI.

RESEARCH INFORMATION (Check all of the basic sources consulted and cite specific important sources) Title Records Census Records Property Tax Records Local Histories ✓ Sanborn Maps ☐ Biographical Sources SHPO Files Interviews ✓ Obituaries Newspapers State Archives Historic Photographs City Directories Building Permits State Library Local Library: University Library: Other Repository: Historical Society: Museum of the Oregon Territory; OHS

Bibliography: Portland City Directory, 1889; 1899-1900; Journal 3/24/1936 p26; Sanborn maps, 1911, 1925.

Printed on: 6/18/2009 Page 138 of 240