### FILBERT RUN PARK MASTER PLAN

### WHAT WE HEARD AT THE 2ND PUBLIC MEETING....

### Overall Character/Planting

- Like the use of Native Plants
- Like keeping the existing tree canopy/minimal grading to protect the roots
- Perimeter screening planting that allows some views into the park

#### Desired Programmatic Elements

- A central looped pathway similar to the location shown in Option 3
- A central play area, similar to the locatoin shown in Option 3
- Small shelter near the play area
- A more direct connection from the neighborhood to the east to the shelter and play area, similar to Option 2
- A few picnic tables throughout the site
- A Play Area with opportunities for a variety of ages, not just young children
- A Play Area with some sort of structured play such as swings, a tire swing, zip line, or larger climbing structure
- Like the idea of low-maintenance eco-lawn on the west side
- Dog waste bag dispensers/Garbage Cans

#### Stream Channel

- Minimal improvements to the stream channel. Like the current location.
- Would like to see a Pedestrian crossing(s)

## FILBERT RUN PARK MASTER PLAN **PARK ENTRY** Hazelnut Ave. SIGN LEDGE STONE AT OUTFALL LOOPED **PLAY AREA** 6' WIDE **PATHWAY** SHELTER WOOD BRIDGE BENCH **ECO-LAWN OPEN LAWN PICNIC TABLE PEDESTRIAN** BRIDGE SEATING

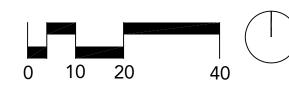
Westwood



**BOULDERS** 

PARK ENTRY

WITH KIOSK



PERIMETER

**SCREENING** 

**PLANTING** 







## FILBERT RUN PARK MASTER PLAN



**Foot Bridge** 




**Climbing Boulders** 



**Nature Play Climbing Structure** 



**Nature Play Tunnel** 



Nature Play Stepping Stumps



Structured Play Element




**Structured Play Element** 


### PRECEDENT PHOTOS - PLAY AREAS



# FILBERT RUN PARK MASTER PLAN








**Foot Bridge** 



Shelter



Interpretive Signage



**Native Plantings** 



**Seating Boulders** 

### PRECEDENT PHOTOS - SITE ELEMENTS

